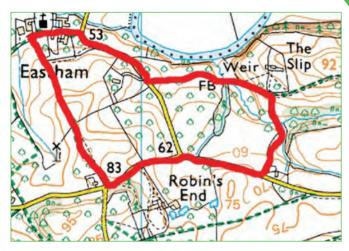
TEME VALLEY SOUTH

For information about geocaches and local stories connected to these walks, please visit http://www.temevalleysouth.org.uk

Please observe the Countryside Code

Please respect livestock and growing crops.



Disclaimer

Every effort has been made to ensure the accuracy of this information at the time of printing. However, Our Stories in Living History & Teme Valley South Churches cannot be held responsible for any error, omission or subsequent changes.

Acknowledgements

With thanks to the local people of the Teme Valley South for all their contributions to this project.

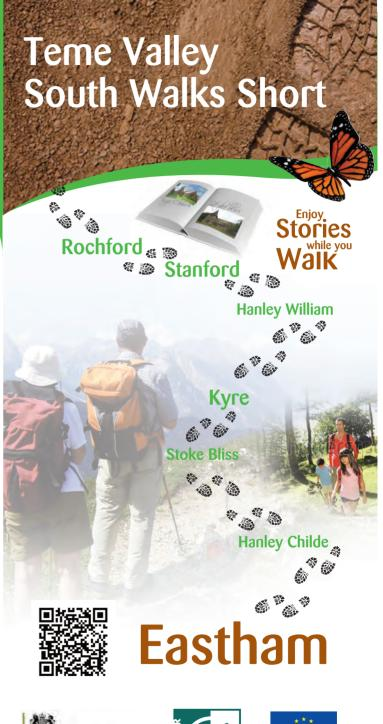
Text and photos: © Clare Perkins (Edited by R. Barlow)

please visit www.temevalleysouth.org.uk



This project is supported by the Rural Development Programme for England, for which Defra is the Managing Authority, part financed by the European Agricultural Fund for Rural Development: Europe investing in rural areas.

Designed & Printed by Rotary Printers (Stourport-on-Severn) Ltd., Tel: 01299 823839. Printed on recycled paper by a FSC Source









The European Agricultural Fund for Rural Development: Europe investing in rural areas

Eastham: Farmland, weir and views over the river Teme.

OUR STORIES IN LIVING HISTORY: TEME VALLEY SOUTH

LENGTH: 1.5 miles

1. Walk out of the gate into the churchyard and turn right.

Continue along the farm track, before turning left immediately after the Black and White house "The Old Parsonage" to take a stile. Carry on until you reach a gate on your left. Go through the gate and cross the field, keeping the field boundary on your right.

2. Take the stile at the top of the field and continue along the field boundary on the right.

Take two stiles to join the road. At the road, turn left and follow it along. When the roads fork, bear right and continue.



12










3. Take the public footpath, which is signposted on your left.

Follow the farm track and go through the metal gate on your left. Cross the track and take the gate opposite you. Continue until you see the bridge across the brook and weir. Walk over the bridge and up the incline. At the top of the slope, turn right and go through the gate, which



takes you out onto the road. Turn right and follow the road. Take the first left turn into the farm and back to Eastham Church.